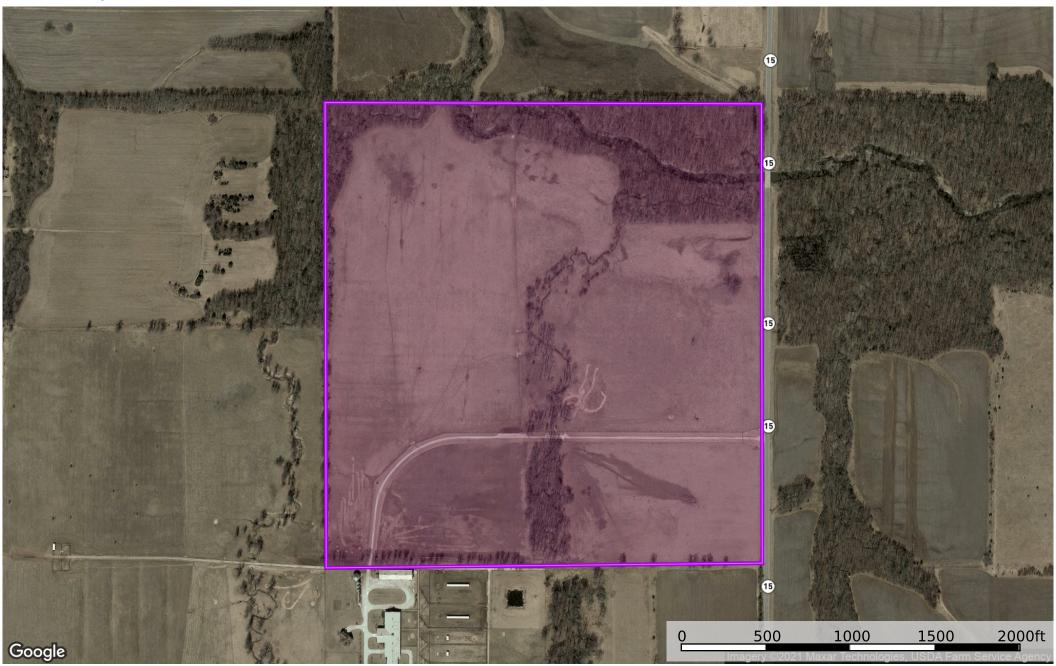
Bauernhof, LP - Tract 1 Monroe County, Missouri, AC +/-



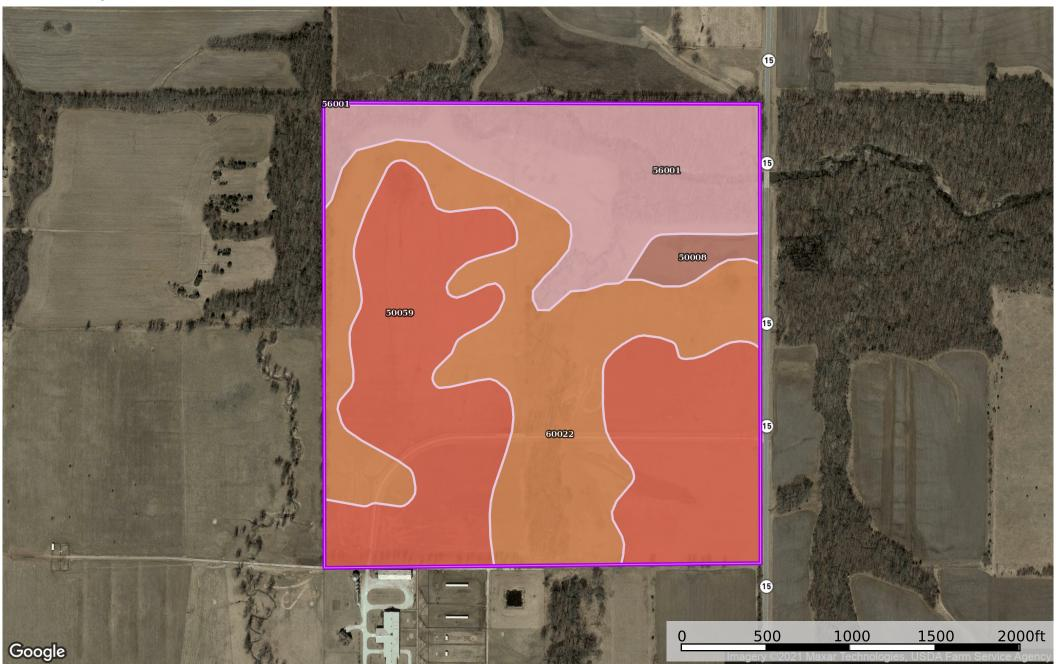


Tract 1 - 161 ac



Bauernhof, LP - Tract 1 Monroe County, Missouri, AC +/-





Tract 1 - 161 ac



| Tract 1 - 161 ac 161.0 ac

SOIL CODE	SOIL DESCRIPTION	ACRES	%	CPI	NCCPI	CAP
50059	Mexico silt loam, 1 to 4 percent slopes, eroded	65.1	40.44	0	73	3e
60022	Leonard silt loam, 1 to 6 percent slopes, eroded	55.35	34.38	0	62	3e
56001	Piopolis silty clay loam, 0 to 2 percent slopes, occasionally flooded	36.73	22.82	0	77	3w
50008	Keswick silt loam, 5 to 9 percent slopes, eroded	3.82	2.37	0	60	3e
TOTALS		160.9 9(*)	100%	-	69.83	3.0

(*) Total acres may differ in the second decimal compared to the sum of each acreage soil. This is due to a round error because we only show the acres of each soil with two decimal.

Capability Legend

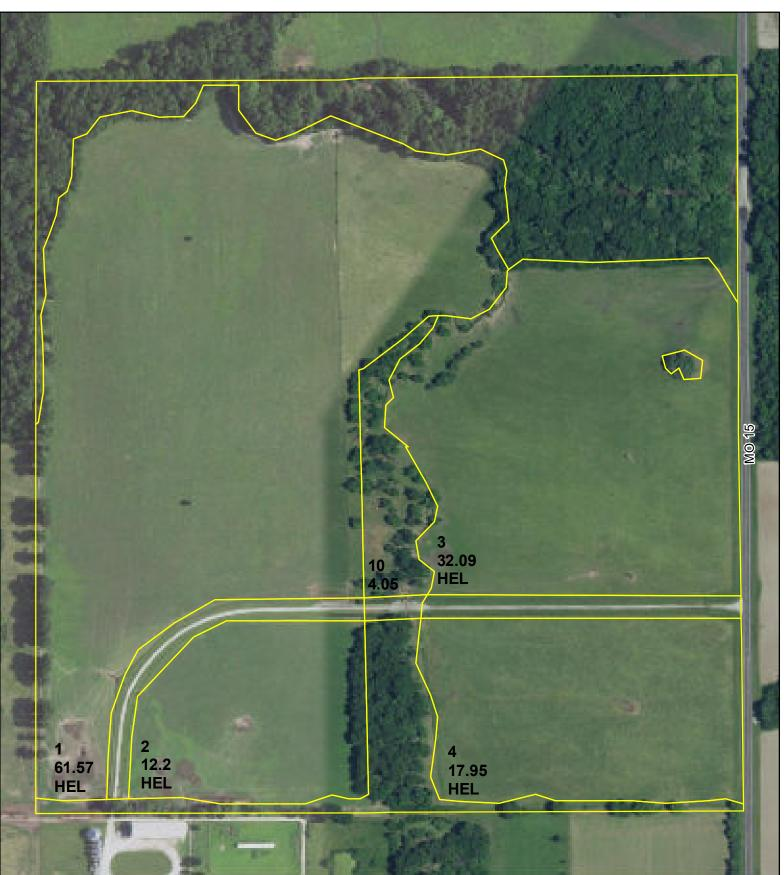
Increased Limitations and Hazards

Decreased Adaptability and Freedom of Choice Users

Land, Capability									
	1	2	3	4	5	6	7	8	
'Wild Life'	•	•	٠	٠	•	٠	•	٠	
Forestry	٠	٠	٠	٠	٠	٠	٠		
Limited	٠	٠	٠	٠	٠	٠	•		
Moderate	٠	٠	٠	٠	٠	٠			
Intense	•	•	٠	•	•				
Limited	٠	٠	٠	٠					
Moderate	٠	•	٠						
Intense	٠	•							
Very Intense	٠								

Grazing Cultivation

- (c) climatic limitations (e) susceptibility to erosion
- (s) soil limitations within the rooting zone (w) excess of water



All Measurements are For FSA Programs Only

Wetland Determination Identifiers

- Restricted Use
- Limited Restrictions
- Exempt from Conservation Compliance Provisions

Disclaimer: Wetland identifiers do not represent the size, shape or specific determination of the area. Refer to your original determination (CPA-026 and attached maps) for exact wetland boundaries and determinations, or contact NRCS.

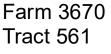
Audrain Co. FSA

C=Com - Alf=Alfal-FG SB=Soybn-COM-GR - O=Oats-Spring-GR WHT=Wheat-SRW-GR - HRW=Wheat-HRW-GR MILO=Sorgh-GRS-GR - Rye=Rye-none-GR LS=Grass-TalFesLS - CLOVR=clovr-red-FG GZ=Grass-TalFescGZ - Hay=Grass-TalFescFG CCB=covrc-bob-co - CCC=covrc-ceg-co PEAS=peas-yel-DE - BUKWT=buckwheat-SD *Unless notated on Map

1:4,250

Program Year: 2022 Created: 10/14/2021 Flown: 2020-06-17





		FARM: 3670
Missouri	U.S. Department of Agriculture	Prepared: 11/17/21 2:37 PM
Audrain	Farm Service Agency	Crop Year: 2022
Report ID: FSA-156EZ	Abbreviated 156 Farm Record	Page: 1 of 2

DISCLAIMER: This is data extracted from the web farm database. Because of potential messaging failures in MIDAS, this data is not guaranteed to be an accurate and complete representation of data contained in the MIDAS system, which is the system of record for Farm Records.

Farm Identifier **Operator Name** NONE Farms Associated with Operator: 1023, 1689, 1696, 1908, 1992, 2228, 2229, 2614, 3903, 4034, 4288, 4948, 5082, 5316, 5885, 5886 ARC/PLC G/I/F Eligibility: Ineligible-Complete G/I/F History CRP Contract Number(s): None DCP CRP WRP WBP Farmland Cropland EWP Cropland Cropland 161.86 127.86 127.86 0.0 0.0 0.0 0.0

State Conservation	Other Conservation	Effective DCP Cropland	Double Cropped	MPL/I	FWP		
0.0	0.0	127.86	0.0	0.0	0		
				ARG	C/PLC		
PLC		ARC-CO	ARC-IO	0	PLC-Default	ARC-CO-Default	ARC-IC-Default
NONE	Ξ	NONE	NONE		SORGH, SOYBN	NONE	NONE
Сгор		ase eage		LC ield	CCC-505 CRP Reduction		
GRAIN SORGHL	JM 6	.6	7	78	0.00		
SOYBEANS	7	<i>.</i> .4		21	0.00		
Total Base Acre	es: 14	4.0					

Farm

Status

Active

GRP

0.0

Number of

Tracts

1

Tract Number: 561

Description J1 S34 T53N R10W tion : Audrain, MO ANS

ANSI Physical Location: Audrain, MO

FSA Physical Location : BIA Range Unit Number:

HEL Status: HEL: conservation system is being actively applied

Wetland Status: Wetland determinations not complete

WL Violations: None

Farmland	Cropland	DCP Cropland	WBP	WRP	EWP	CRP Cropland	GRP
161.86	127.86	127.86	0.0	0.0	0.0	0.0	0.0
State Conservation	Other Conservation	Effective DCP Cropland	Double Cropped		MPL/FWP		
0.0	0.0	127.86	0.0		0.0		

Сгор	Base Acreage	PLC Yield	CCC-505 CRP Reduction
GRAIN SORGHUM	6.6	78	0.00
SOYBEANS	7.4	21	0.00
Total Base Acres:	14.0		

Owners: BAUERNHOF LP

Audrain

Report ID: FSA-156EZ

U.S. Department of Agriculture Farm Service Agency FARM: 3670

Prepared: 11/17/21 2:37 PM

Crop Year: 2022

Abbreviated 156 Farm Record

Page: 2 of 2

DISCLAIMER: This is data extracted from the web farm database. Because of potential messaging failures in MIDAS, this data is not guaranteed to be an accurate and complete representation of data contained in the MIDAS system, which is the system of record for Farm Records.

Other Producers: None